## If stopping and appreciating

the sensitive beauty of a few pleasing roadside flowers here and there



appeals to you, please make your way to our town.



Nitta Shrine located on the top of Mt. Eno is a prestigious shrine of the Satsuma domain. To reach the top climb the mildly inclined 322 steps surrounded by a forest. You will enjoy the freshness of the natural



The 2nd lord of the Satsuma Clan, Shimadzu Mitsuhisa, described this hot spring as "outstanding". It is lined with ryokan, Japanese style inns. The waterfall with a drop of 6 meters is in the center of the town.



here marine sports and cruising can be njoyed in its surrounding beautiful sea. ou will find oddly-shaped rocks created





This uninhabited island has one of the most beautiful oceans in Japan. You can enjoy marine sports and camping in summer. Visitors can also enjoy eeding some of the about 130 wild deer living there.



There are many attractive places to enjoy such as public bathhouses regularly visited by local people, ryokans, Japanese style inns, and a hilltop hotel offering panoramic views of the East China Sea. During the harvest season (from Dec to Feb) of This lodging house makes use of a former express train with sleeping berths known as Naha, which was in operation until 2008. Meet local people as well as









Both adults and children can enjoy tennis, putting golf, fishing and other activities. A major swimming beach of Kumamoto is close by. There are also camping-site and log cottages. Stay over and enjoy the beautiful sunset and night sky. Serves multi-national cuisines, homemade jam, juice and wine made from fruit picked in the home garden. The farm commands a panoramic view of Shiranui Sea as well as seasonally blooming fluwers.





This teahouse was established by Matsui Naovuki, lord of Yatsushiro, for his mother Beautiful Higo irises and Iris laevigata bloom near the pond in early summer, and spectacular foliage with autumn color spread out before you. Successive family treasures of Matsui family are on display in the house. Designated as national historical property.




Designated as national historical property. Located near the mouth of the Kuma River, it is one of the three fastest rivers in Japan. According to Japan's oldest chronicle Nihon Shoki,

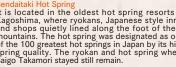


with a drop of 70 meters and a suspension bridge across the












Ningyo iwa
One of the oddly-shaped rocks
on Nishikata Coast along the
Route 3. It is said this rock
was created by the strong
feeling of a mother who died
on the beach while waiting to
meet her husband and her
child You can enjoy the nild. You can enjoy the eautiful sandy beach on the



A part of the Kagoshima prefectural Natural Park and with a number of oddly-shaped rocks and reefs along the coastline. The sun setting over the rock with a shrine gate is spectacular. You can also enjoy this beautiful view from the train windows.






















niov historic whitewashed walls, retro









